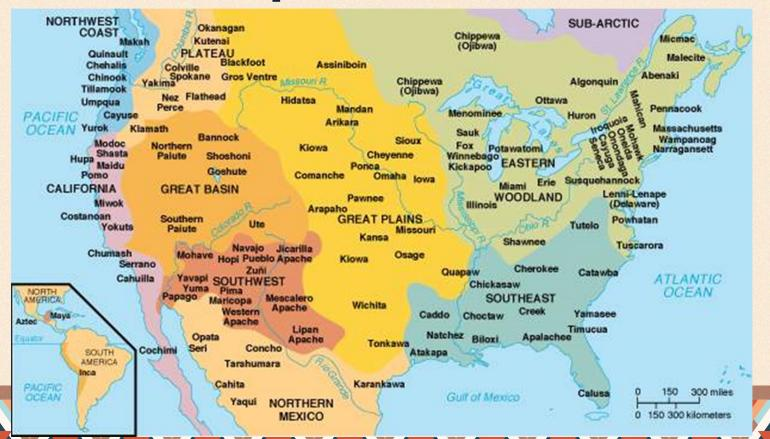
Unit 5, Lesson 15

## **Native American Land Over Time**



## Map Showing Areas Where Native Americans Lived before Columbus and Europeans Arrived



<u>Indigenous</u> People

#### Resource 2: Create a Timeline Showing the Settlement of English Colonies by Date

<u>Directions</u>: The names of the 13 Original English Colonies appear in alphabetical order below with the year in which each colony was settled. Fill in the chart below with the year in which each colony was settled, the name of the colony, and the name of Indigenous group(s) that lost control of that territory.

Connecticut: 1636 Massachusetts: 1620 North Carolina: 1663 Virginia: 1607

Delaware: 1638 New Hampshire: 1623 Pennsylvania: 1681

Georgia: 1732 New York: 1664 Rhode Island: 1636

Maryland: 1632-1634 New Jersey: 1665 South Carolina: 1663

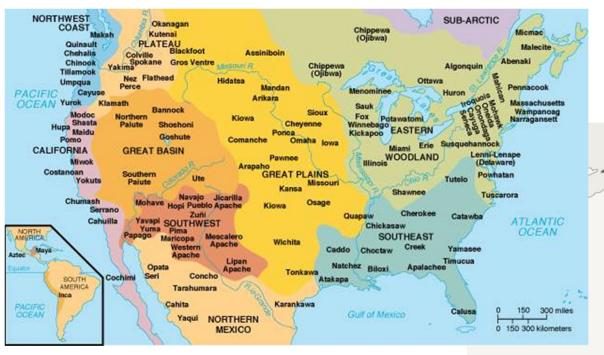
Year	Name of English Colony Settled	Native American Group or Groups Losing Their Lands (see Resource 1 and 3)
1607	Virginia	

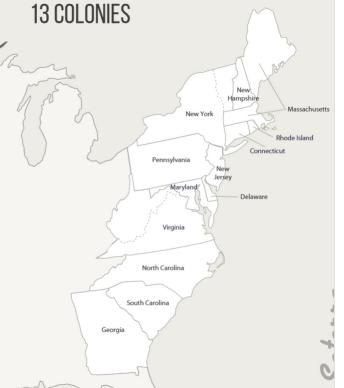
Fill in the first two columns of the timeline with the date of settlement and the name of the English colony.



Compare the location of each colony to the where indigenous groups lived before the arrival of Europeans.

Fill in the third column on Resource 2.





#### Resource 2: Create a Timeline Showing the Settlement of English Colonies by Date

<u>Directions</u>: The names of the 13 Original English Colonies appear in alphabetical order below with the year in which each colony was settled. Fill in the chart below with the year in which each colony was settled, the name of the colony, and the name of Indigenous group(s) that lost control of that territory.

Connecticut: 1636 Massachusetts: 1620 North Carolina: 1663 Virginia: 1607

Delaware: 1638

New Hampshire: 1623

Pennsylvania: 1681

Georgia: 1732

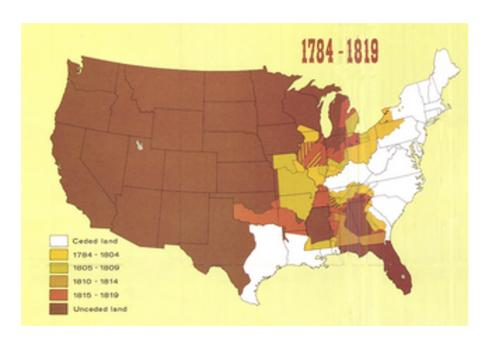
New York: 1664

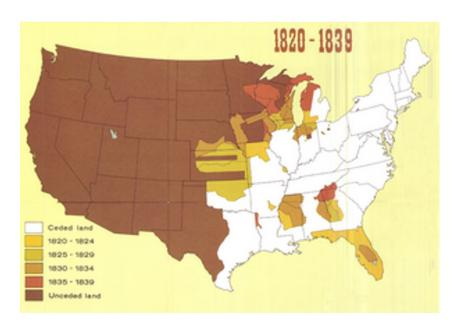
Rhode Island: 1636

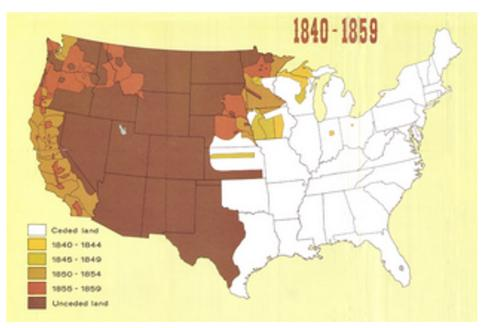
Maryland: 1632-1634 New Jersey: 1665 South Carolina: 1663

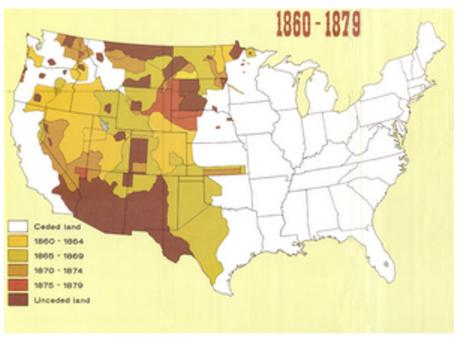
Year	Name of English Colony Settled	Native American Group or Groups Losing Their Lands (see Resource 1 and 3)
1607	Virginia	Powhatan, Tuscarora

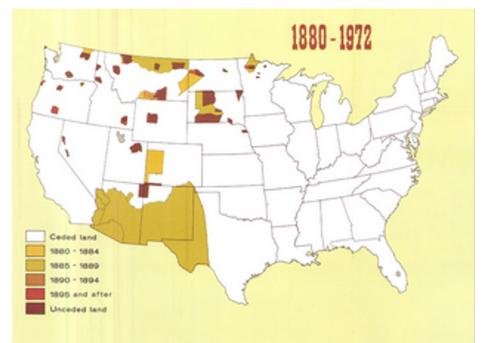
# Arrange the maps in chronological order.

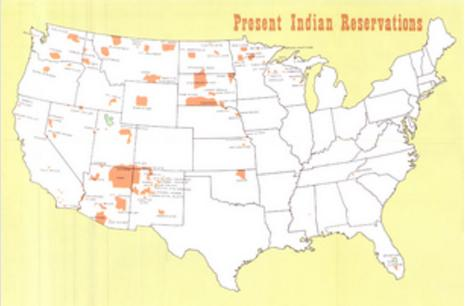












► How did control of the land that became the United States change over time?

1. Which of the following best describes how the land controlled by Native Americans changed between 1607 and 1732?

- A. the English and Native American both got control over more land
- B. the English and Native American both lost control over more land
- C. the English lost control over land while the Native Americans got more land
- D. the English got control over more land while the Native Americans lost land

1. Which of the following best describes how the land controlled by Native Americans changed between 1607 and 1732?

- A. the English and Native American both got control over more land
- B. the English and Native American both lost control over more land
- C. the English lost control over land while the Native Americans got more land
- D. the English got control over more land while the Native Americans lost land

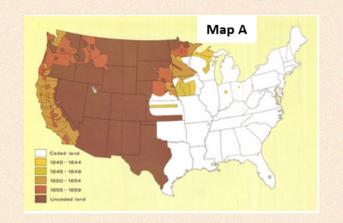
2. Which of the following BEST describes what happened to Native American lands between 1607 and 1732?

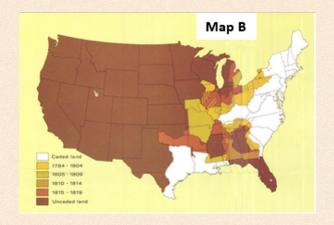
- A. Native Americans started to farm lands
- B. Native Americans started hunting and fishing
- C. England created new colonies in America
- D. England won a war against Native Americans

2. Which of the following BEST describes what happened to Native American lands between 1607 and 1732?

- A. Native Americans started to farm lands
- B. Native Americans started hunting and fishing
- C. England created new colonies in America
- D. England won a war against Native Americans

The maps below show areas of land controlled by Native Americans

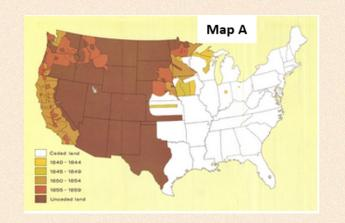


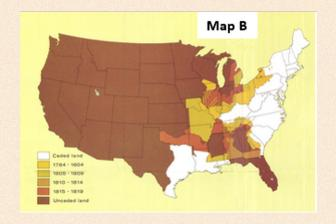


3. Which map shows what the map would have looked like when Europeans first settled in the area that became Delaware?

- A. Map A
- B. Map B

The maps below show areas of land controlled by Native Americans





3. Which map shows what the map would have looked like when Europeans first settled in the area that became Delaware?

- A. Map A
- B. Map B

4. Place a check next to <u>three</u> of the following statements that MOST LIKELY describe how Native Americans felt about the changes to the map of America over time.

they became proud
they became angry
they became sad
they became happy
they became disappointed

4. Place a check next to <u>three</u> of the following statements that MOST LIKELY describe how Native Americans felt about the changes to the map of America over time.

\_\_\_\_ they became proud

they became angry

they became sad

\_\_\_ they became happy

\_\_\_\_ they became disappointed